#### GO Expansion

# Davenport Diamond Greenway

## **Community Liaison Committee**

April 20, 2023

4 p.m - 5 p.m





#### AGENDA: April 20, 2023

- Welcome
- Land Acknowledgment
- Safety Moment
- Greenway Design Update
  - Greenway Detailed Design
  - Updated Views
  - Community Engagement update + upcoming events
- Committee Discussion



#### LAND ACKNOWLEDGEMENT

Let us take a moment to acknowledge we are on lands that have been, and continue to be, home to many Indigenous Peoples including the Anishnabeg, the Haudenosaunee and the Huron-Wendat peoples.

We are all Treaty people. Many of us have come here as settlers, as immigrants or involuntarily as part of the trans-Atlantic slave trade, in this generation, or generations past.

We acknowledge the historic and continued impacts of colonization and the need to work towards meaningful reconciliation with the original caretakers of this land.

We acknowledge that Metrolinx operates on territories and lands covered by many treaties that affirm and value the rights of Indigenous communities, Nations and Peoples.

We understand the importance of working towards reconciliation with the original caretakers of this land. At Metrolinx, we will conduct business in a manner that is built on a foundation of trust, respect and collaboration.



# **SAFETY MOMENT**

# Greenway Design Update



#### **Greenway Detail Design**

- Work is in progress for the Tender Documents;
- Further coordination on utilities;
- Ongoing meetings with City of Toronto to review key elements - the Dog Off Leash Area, the raised Dupont sidewalk, connections to Davenport Village Park, and Davenport Road.



#### Views of the Public Realm - Looking North Across Campbell Park



#### **Evening Views - Looking north across Campbell Park**





#### Views of the Public Realm - looking northeast from Campbell Park



#### **Views - Paton Road Underpass**



#### Multi-Use Path South of Wallace Avenue



#### Market Square at Wallace Avenue



#### Pedestrian Bridge over CP Rail





#### **Davenport Diamond Public Realm - Connection Points**



Davenport Diamond Guideway and Greenway Key Greenway Connection Points **Employment Areas** Parks and Public Amenities New Toronto Public Library Branch Wallace Crossing Paton Rd. Crossing Antler Street Community Commercial Hub Wade Ave. Connection Dupont Street

Lansdowne TTC Station

Wallace Ave.

Paton Rd.

Lappin Ave./Antler St. Dupont St. CP Rail Corridor

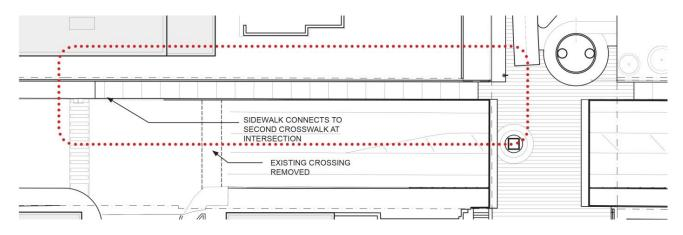
Connection to Davenport Road



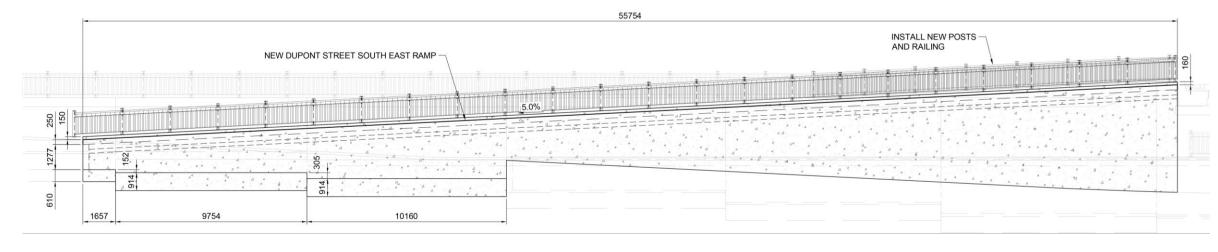
Bloor St. W

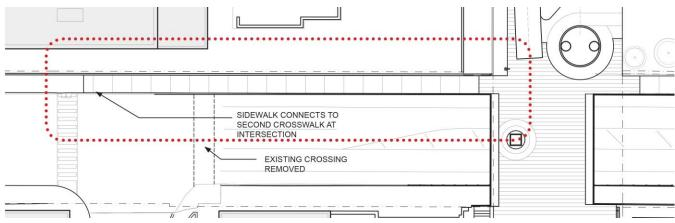
#### **Pedestrian Connections at Dupont Street Sidewalk**





#### **Pedestrian Connections at Dupont Street Sidewalk**

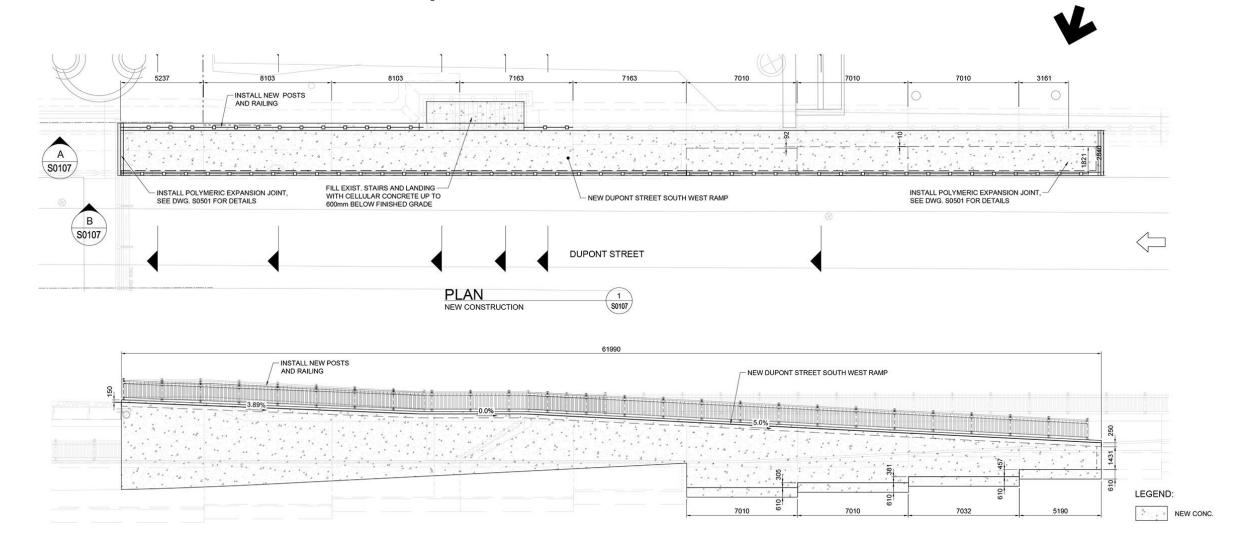




East Sidewalk

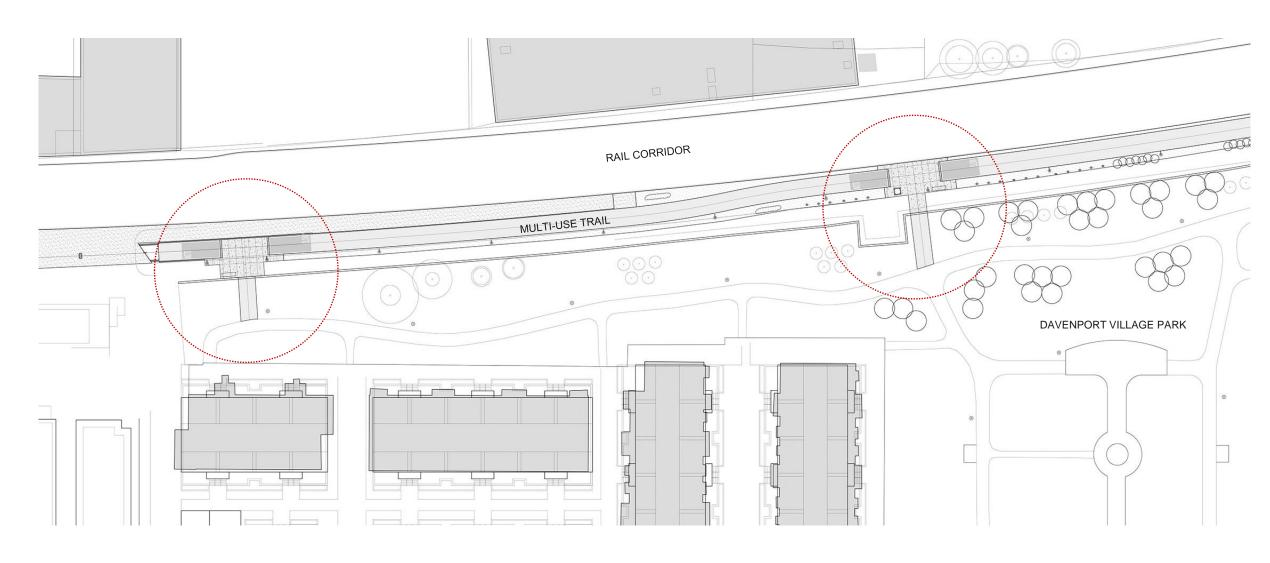


#### **Pedestrian Connections at Dupont Street Sidewalk**

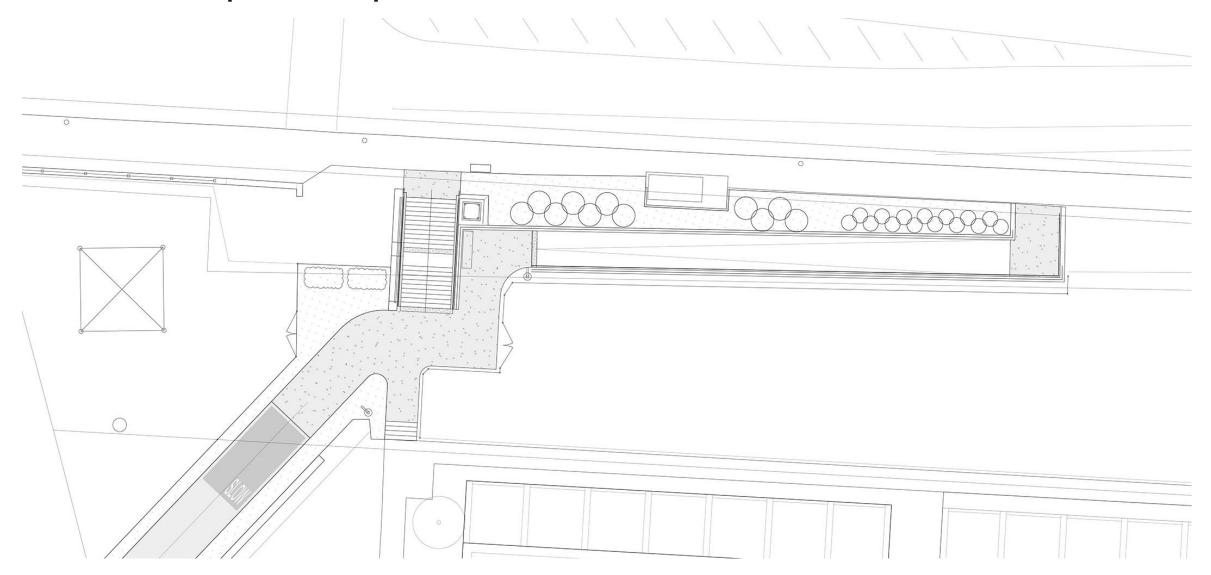




#### Pedestrian Connections at Davenport Village Park



#### Pedestrian Ramp at Davenport Road



#### Pedestrian Ramp at Davenport Road at Caledonia Park Road





#### Community Engagement: Next Steps

 Ongoing CLC meetings and Project Website updates - May 18 next scheduled CLC meeting

- 2. Pop-up: Symington Ave Playground- April 25, 4 pm 6 pm
- 3. Pop-Up: Campbell Park, May 9, 4 pm 6 pm

Pop-up details subject to change, and weather permitting

#### Davenport Diamond Greenway Design Schedule

Stage 1	Preliminary Design	25%	April - September 2021 - <b>Completed</b>
Stage 2	Detail Design	50 / 75%	September - March 2022 - <b>Completed</b>
		95%	April 2022 - February 2023- <b>Completed</b>
		100%	February 2023 - April 2023
Stage 3	Tender		Spring 2023
Stage 4	Construction		Fall 2023



### COMMITTEE DISCUSSION



# Stay in Touch!

TorontoWest@Metrolinx.com

Twitter.com/GOExpansion

Metrolinx.com/Subscribe

Metrolinx.com/Davenport



# **△** METROLINX