GO Expansion

Davenport Diamond Greenway

Community Liaison Committee

July 20, 2023

4 p.m - 5 p.m





AGENDA: July 20, 2023

- Welcome
- Land Acknowledgment
- Safety Moment
- Greenway Design Update
 - Greenway Detailed Design
 - Updated Views
 - Community Engagement update + upcoming events
- Committee Discussion



LAND ACKNOWLEDGEMENT

Let us take a moment to acknowledge we are on lands that have been, and continue to be, home to many Indigenous Peoples including the Anishnabeg, the Haudenosaunee and the Huron-Wendat peoples.

We are all Treaty people. Many of us have come here as settlers, as immigrants or involuntarily as part of the trans-Atlantic slave trade, in this generation, or generations past.

We acknowledge the historic and continued impacts of colonization and the need to work towards meaningful reconciliation with the original caretakers of this land.

We acknowledge that Metrolinx operates on territories and lands covered by many treaties that affirm and value the rights of Indigenous communities, Nations and Peoples.

We understand the importance of working towards reconciliation with the original caretakers of this land. At Metrolinx, we will conduct business in a manner that is built on a foundation of trust, respect and collaboration.



SAFETY MOMENT

Greenway Design Update



Greenway Detail Design

- Work is in progress for the 100% Detailed
 Design and preparation of Tender Documents
- Further coordination on utilities;
- Ongoing meetings with City of Toronto to review key elements - the Dog Off Leash Area, the raised Dupont sidewalk, connections to Davenport Village Park, and Davenport Road.



Views of the Public Realm - Looking North Across Campbell Park



Evening Views - Looking north across Campbell Park





Views of the Public Realm - looking northeast from Campbell Park



Views - Paton Road Underpass



Multi-Use Path South of Wallace Avenue



Market Square at Wallace Avenue



Pedestrian Bridge over CP Rail





Davenport Diamond Public Realm - Connection Points



Davenport Diamond Guideway and Greenway Key Greenway Connection Points **Employment Areas** Parks and Public Amenities New Toronto Public Library Branch Wallace Crossing Paton Rd. Crossing Antler Street Community Commercial Hub Wade Ave. Connection Dupont Street Connection to Davenport Road

Lappin Ave./Antler St.

Dupont St. CP Rail Corridor



Davenport Road

Bloor St. W

Paton Rd.

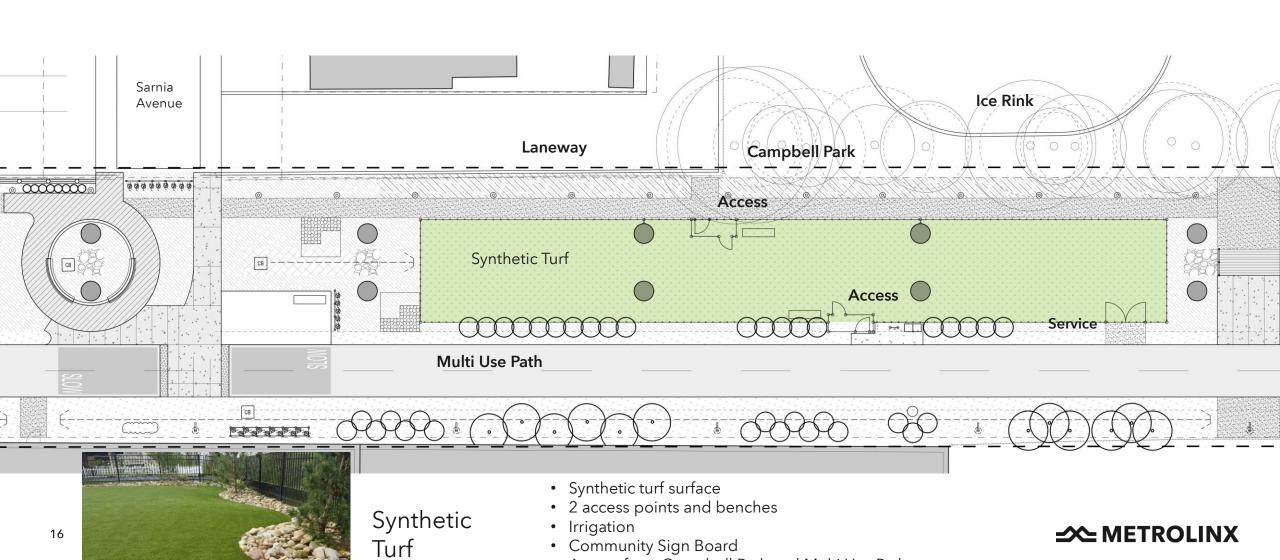
Wallace Ave.

Dog Off Leash Area



Dog Off Leash Area





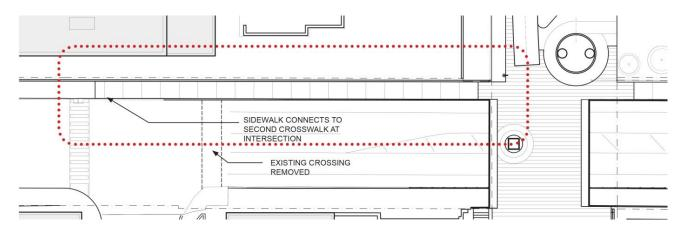
• Access from Campbell Park and Multi Use Path

Dog Off Leash Area

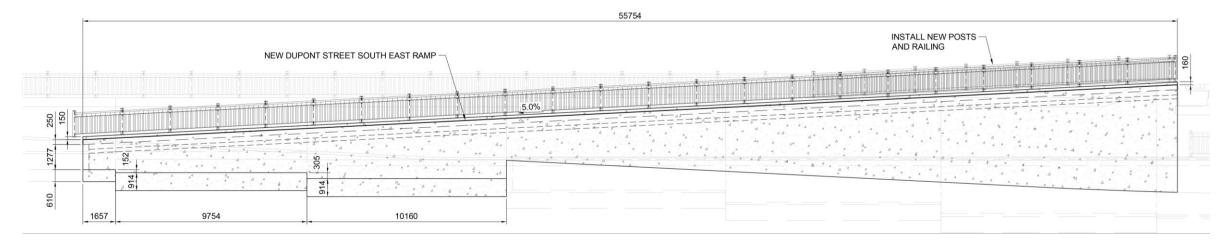


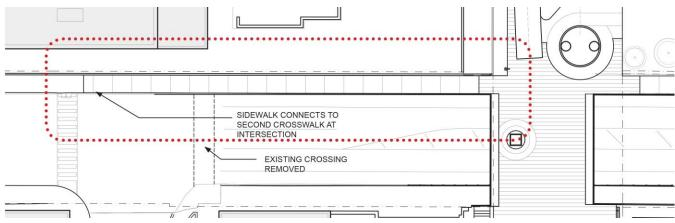
Pedestrian Connections at Dupont Street Sidewalk





Pedestrian Connections at Dupont Street Sidewalk





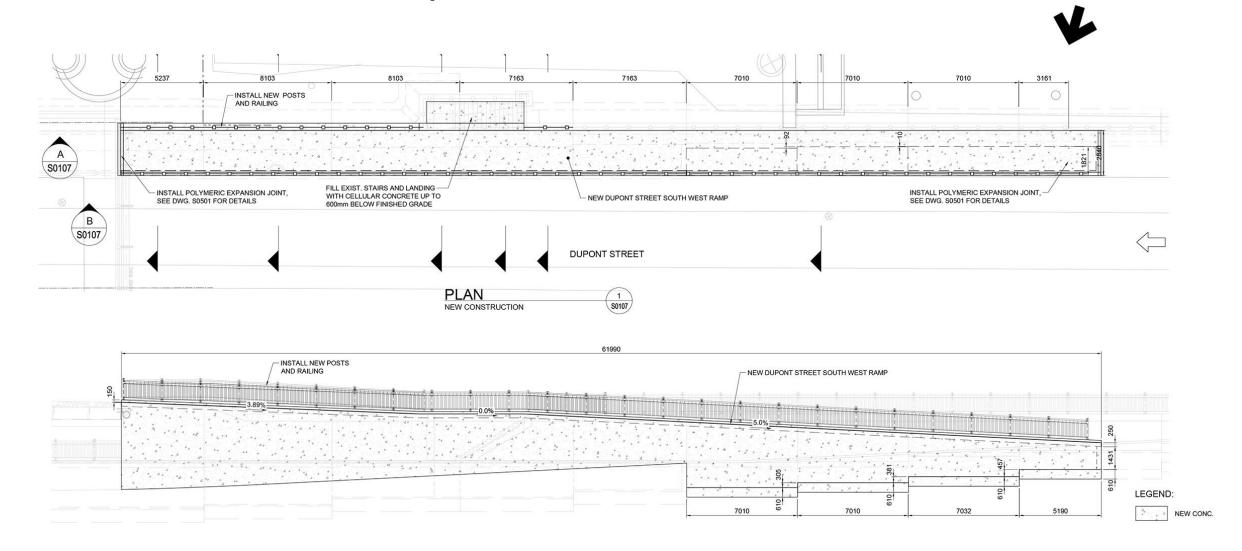
East Sidewalk



Dupont Bridge Square - proposed design

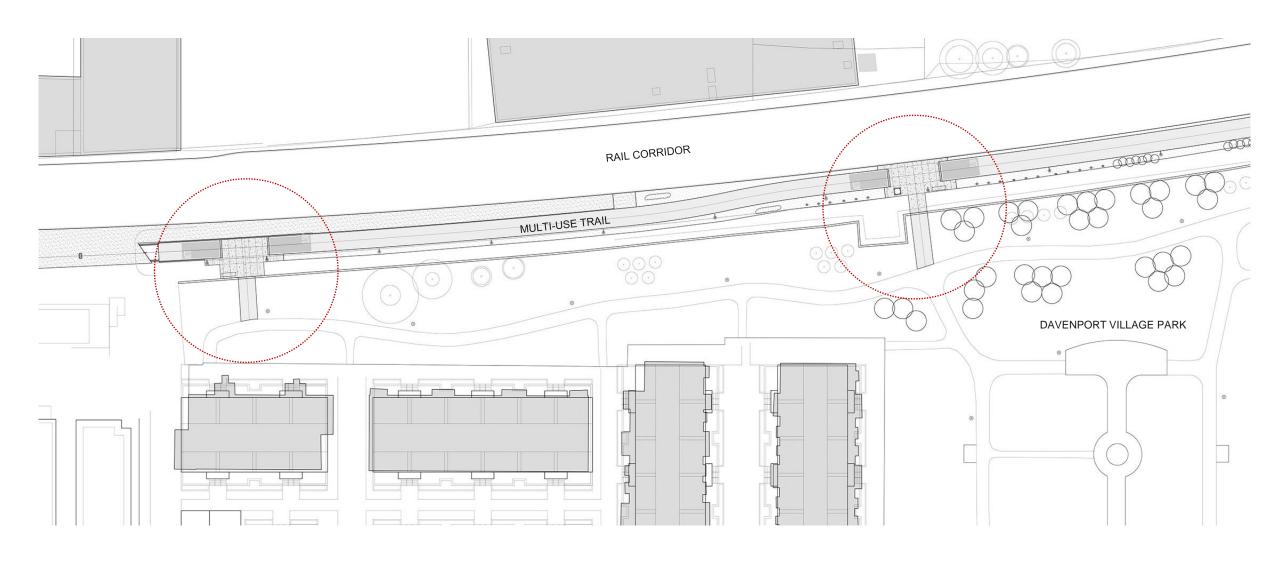


Pedestrian Connections at Dupont Street Sidewalk

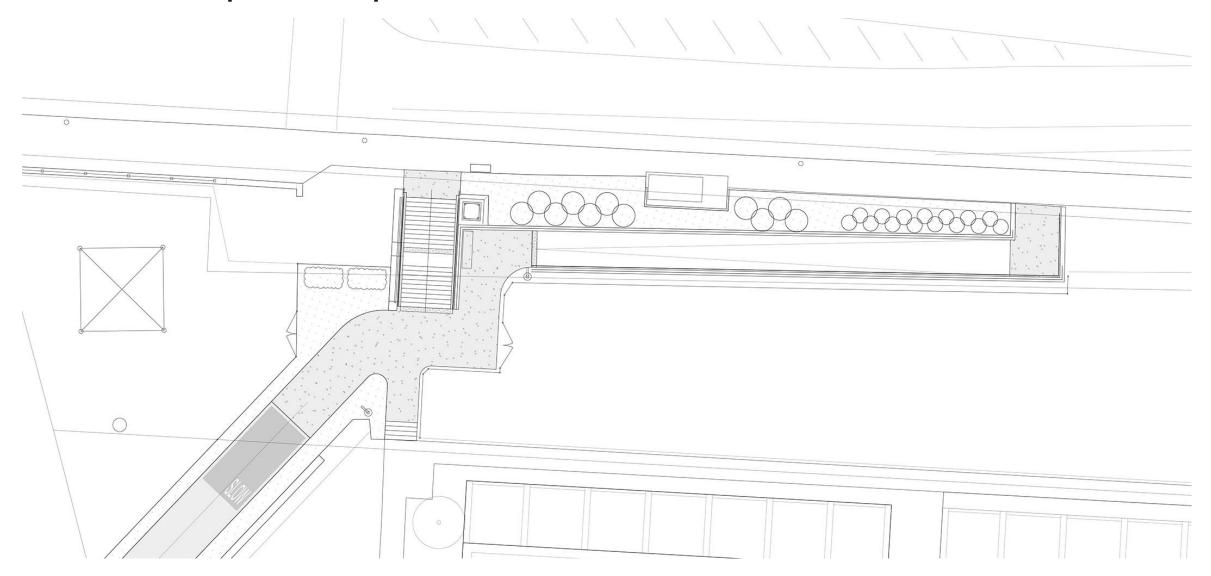




Pedestrian Connections at Davenport Village Park



Pedestrian Ramp at Davenport Road



Pedestrian Ramp at Davenport Road at Caledonia Park Road





Community Engagement: Next Steps

- Ongoing CLC meetings and Project Website updates Aug 17th next scheduled CLC meeting
- 2. July 26, Exhibition GO Pop-Up, 4-6 pm
- 3. July 27, Dufferin Grove Farmers Market, Dufferin Grove Park, 3-7 pm
- 4. Aug 2, West Toronto Railpath (Ernest Ave), 4-6 pm

Pop-up details subject to change, and weather permitting





Davenport Diamond Greenway Design Schedule

Stage 1	Preliminary Design	25%	April - September 2021 - Completed
Stage 2	Detail Design	50 / 75%	September - March 2022 - Completed
		95%	April 2022 - February 2023- Completed
		100%	Summer 2023
Stage 3	Tender		To Follow Detail Design Completion
Stage 4	Construction		To Follow Award of Tender



COMMITTEE DISCUSSION



Stay in Touch!

TorontoWest@Metrolinx.com

Twitter.com/GOExpansion

Metrolinx.com/Subscribe

Metrolinx.com/Davenport



△ METROLINX