#### GO Expansion

## Davenport Diamond Greenway


#### **Community Liaison Committee**

May 16<sup>th</sup>, 2024

4 pm - 5 pm

Cet présentation est disponible en français sur demande. Si vous êtes intéressé, veuillez envoyer un courriel à <u>TorontoWest@metrolinx.com</u>





#### AGENDA: May 16, 2024

- Welcome
- Land Acknowledgment
- Safety Moment
- Greenway Design Update
  - Greenway Detailed Design
  - Community Engagement upcoming events
- Committee Discussion



#### LAND ACKNOWLEDGEMENT

Let us take a moment to acknowledge we are on lands that have been, and continue to be, home to many Indigenous Peoples including the Anishnabeg, the Haudenosaunee and the Huron-Wendat peoples.

We are all Treaty people. Many of us have come here as settlers, as immigrants or involuntarily as part of the trans-Atlantic slave trade, in this generation, or generations past.

We acknowledge the historic and continued impacts of colonization and the need to work towards meaningful reconciliation with the original caretakers of this land.

We acknowledge that Metrolinx operates on territories and lands covered by many treaties that affirm and value the rights of Indigenous communities, Nations and Peoples.

We understand the importance of working towards reconciliation with the original caretakers of this land. At Metrolinx, we will conduct business in a manner that is built on a foundation of trust, respect and collaboration.



# **SAFETY MOMENT**

# Greenway Design Overview



#### **Greenway Detail Design**

Over the last couple of months, Metrolinx has been working with its partners at the City of Toronto and with utilities operators (Hydro One and Toronto Hydro) to review in technical detail the design package to identify and mitigate any potential issues and impacts on utilities and drainage. The technical review process is ongoing, and upon completion, we will proceed to the issuing of the tenders followed by the start of construction.

When this technical review process is complete, we will also provide an update to the community through both virtual and in-person engagement sessions.



#### **Greenway Detail Design**

- Tender documents have been submitted and are under review, with utilities information resulting from THESL and HONI coordination to be added
- Continuing discussions and co-ordination with utilities nearly complete
- Ongoing meetings with City of Toronto to review key elements - connections to Davenport Village Park



#### **Davenport Diamond Public Realm - Connection Points**



Davenport Diamond Guideway and Greenway Key Greenway Connection Points **Employment Areas** Parks and Public Amenities Tallician manda a so المرابع مساسا المساسل مساسل مساسل المساسل المس New Toronto Public Library Branch Wallace Crossing 50 D Paton Rd. Grossing Antler Street Community Commercial Hub Wade Ave. Connection Dupont Street Connection to Davenport Road Bloor St. W Paton Rd. Wallace Ave. Lappin Ave./Antler St. Dupont St. CP Rail Corridor Davenport Road



#### Views of the Public Realm - Looking North Across Campbell Park



#### **Evening Views - Looking north across Campbell Park**





#### Views of the Public Realm - looking northeast from Campbell Park



#### Views - Paton Road Underpass



#### Multi-Use Path South of Wallace Avenue

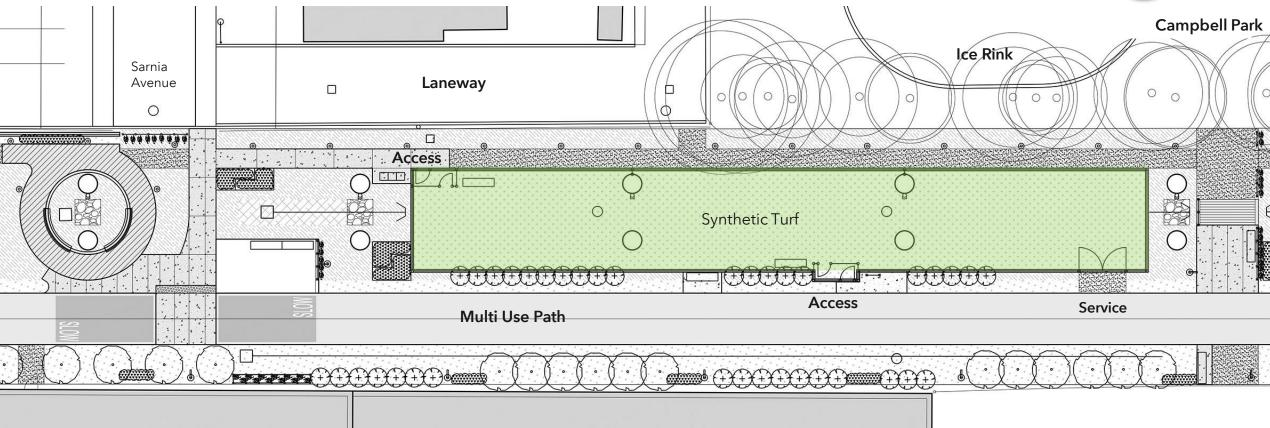


#### Market Square at Wallace Avenue



#### Dog Off Leash Area





Synthetic Turf

- Synthetic turf surface
- 2 access points and benches
- Irrigation
- Community Sign Board
- Access from Campbell Park and Multi Use Path



#### Dog Off Leash Area



#### Dog Off Leash Area



#### Views of the Public Realm - looking northeast from Campbell Park

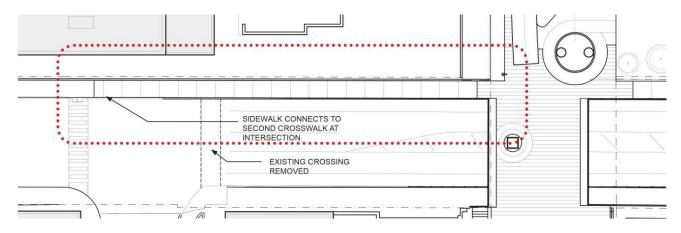


#### Dupont Bridge Plaza - proposed design

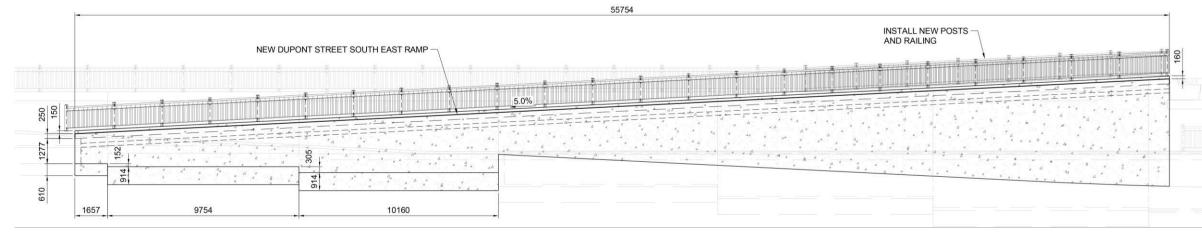


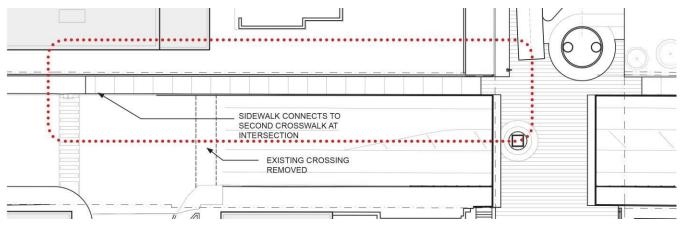
#### Pedestrian Connections at Dupont Street Sidewalk





#### Pedestrian Connections at Dupont Street Sidewalk

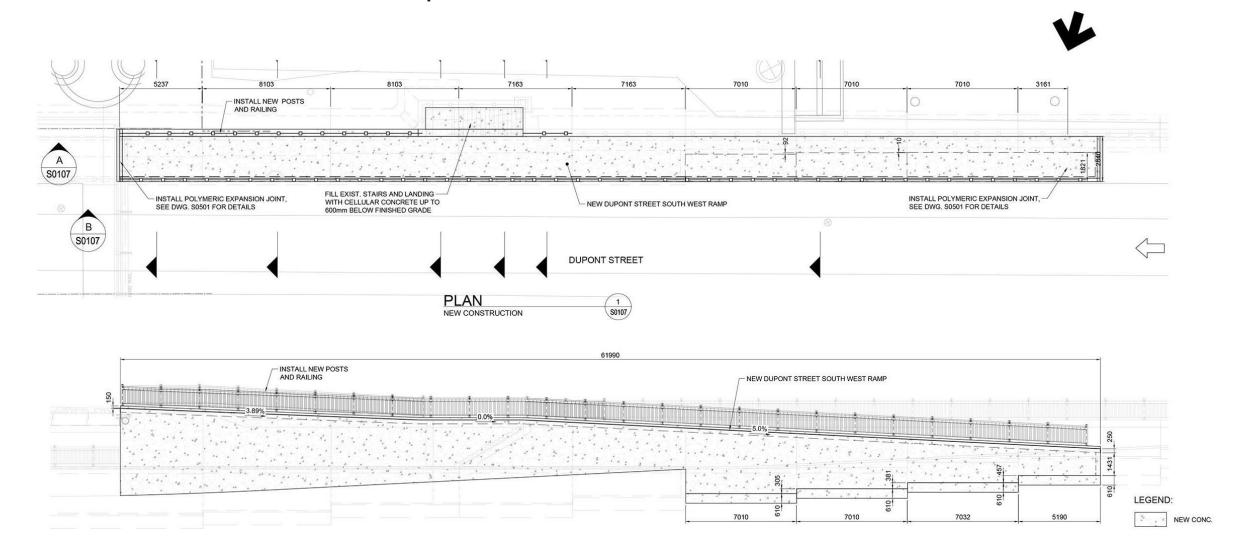




East Sidewalk



#### Pedestrian Connections at Dupont Street Sidewalk

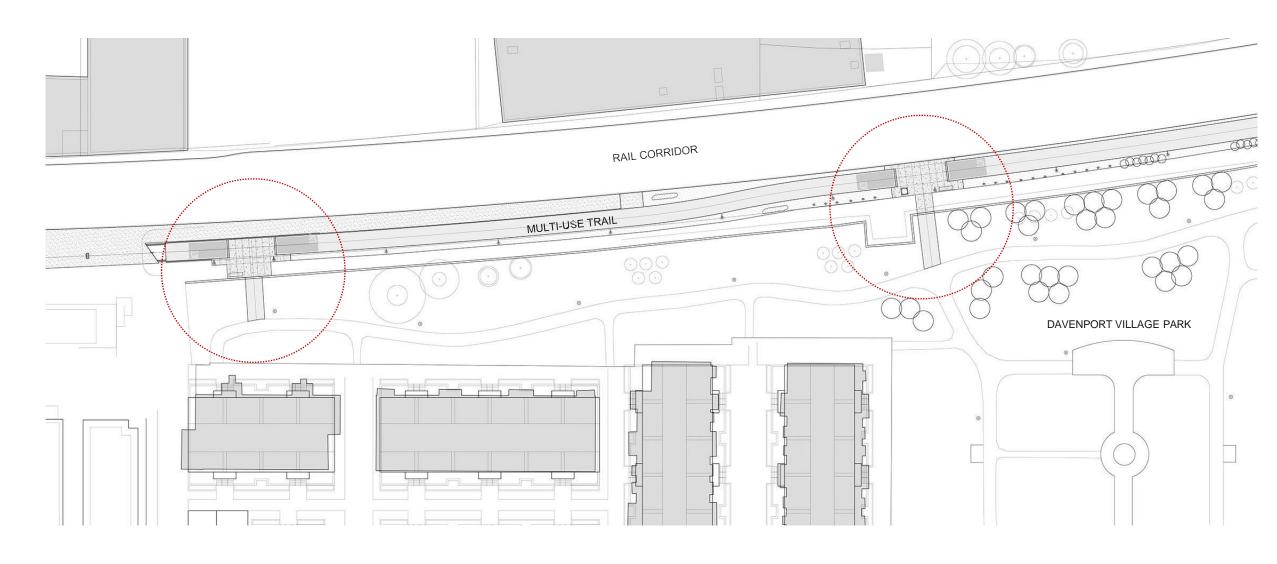


#### Pedestrian Bridge over CP Rail

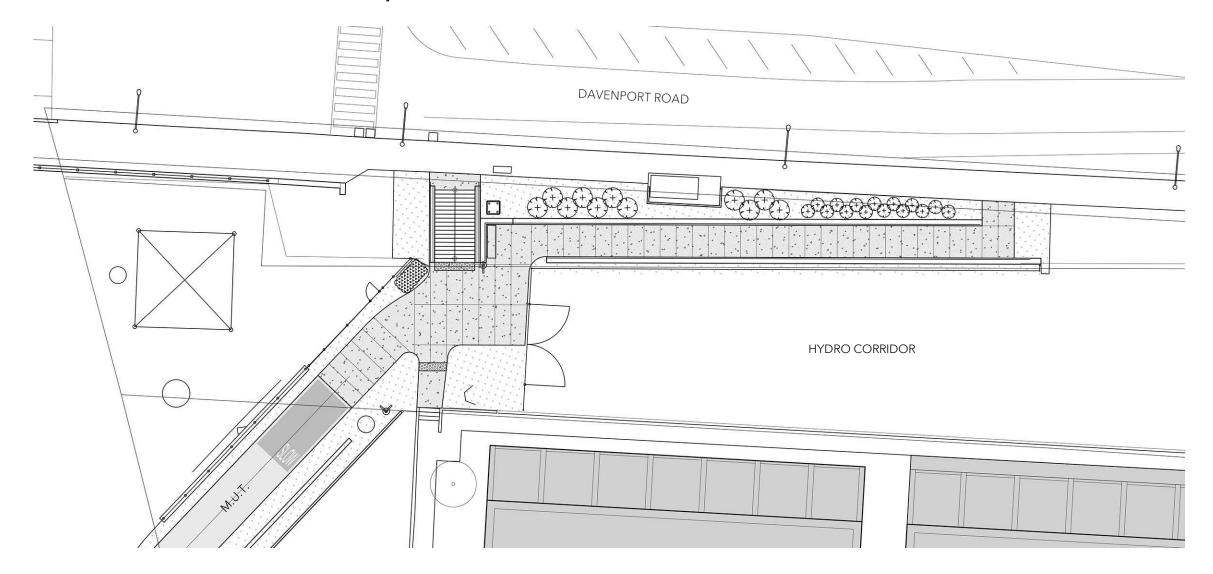




#### Pedestrian Connections at Davenport Village Park



#### Pedestrian Access at Davenport Road





#### Pedestrian Ramp at Davenport Road at Caledonia Park Road





#### Community Engagement: Next Steps

1. Ongoing CLC meetings and Project Website updates - June 20th, 2024 next scheduled CLC meeting







#### Davenport Diamond Greenway Design Schedule

Stage 1	Preliminary Design	25%	April - September 2021 - <b>Completed</b>
Stage 2	Detail Design	50 / 75% 95% 100%	September - March 2022 - <b>Completed</b> April 2022 - February 2023- <b>Completed</b> Summer 2023- <b>Submitted</b> Winter/Spring 2024 - <b>Utility Coordination+ Review</b>
Stage 3	Tender		To Follow Design Review / Utility Completion
Stage 4	Construction  All date	es tentative and subj	To Follow Tender Award ect to change



### Committee Discussion



# Stay in Touch!

TorontoWest@Metrolinx.com

X.com/GOExpansion

Metrolinx.com/Subscribe

Metrolinx.com/Davenport



# **△** METROLINX

Cet présentation est disponible en français sur demande. Si vous êtes intéressé, veuillez envoyer un courriel à <u>TorontoWest@metrolinx.com</u>